2017 FJCL State Latin Forum Geography

Please choose the best possible answer. N.B. Questions 1-5 pertain to ancient cities. 1. Which of these following cities was NOT located in Italia?					
	b. Arretium				d. Ancona
	following cities was b. Nemausus				d. Aquileia
	ormus is located in n b. Sardinia		 umidia		d. Sicily
	of Scodra was loca b. Montenegro				d. Romania
5. The other ancie a. Pannonia	nt name of Siscia is b. Segestica	 c. Va	arciani		d. Sisak
N.B. Questions 6-10 pertain to ancient places and their modern equivalents.6. Noricum is (mostly) modern-daya. Albaniab. Hungaryc. Austriad. Slovakia					
	e ancient Roman na b. Danube			d. Po	
8. The ancient Roman city Gades was located in the ancient province a. Hispania Citerior b. Baetica c. Tarraconensis d. Lusitania					
	in modern-day b. Tunisia)	d. Egy	/pt
	ooli was called b b. Lepis Magna		ans.	d. Hip	po Reglus
N.B. Questions 11-15 pertain to directional geography.11. Which of the following provinces was the most southern?a. Bithyniab. Pamphyliac. Lycaoniad. Mysia					
12. In what directi a. north	on would you go if t b. south	raveling fro c. ea		nna to	Antium? d. west
13. Which province a. Dacia	e is the farthest sou b. Moesia		chaia		d. Thracia

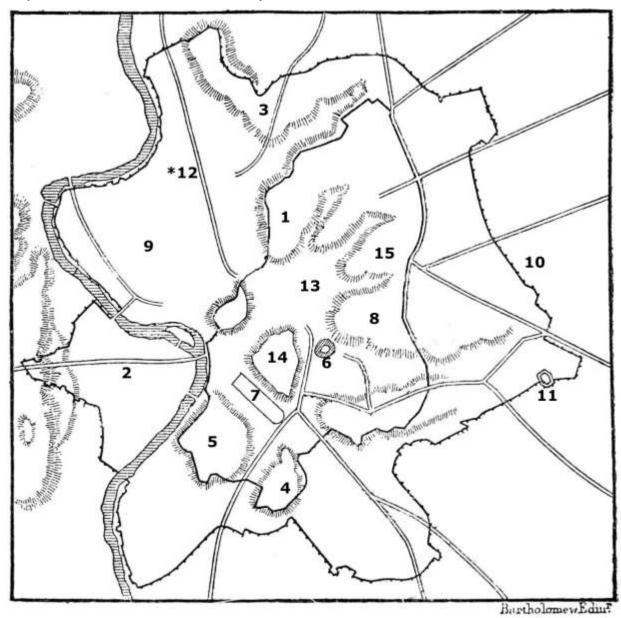
14. Where is the o a. north	city of Narbo in relation to b. south	the Garumna River c. east	? d. west	
15. Which of these a. Corinth	e cities is the farthest nort b. Nicaea	hwest? c. Larissa	d. Tomis	
-	L6-20 pertain to provinc		Empire.	
a. Judaea	ollowing provinces is NOT b. Raetia	c. Moesia	d. Epirus	
17. In what provir a. Syria	nce is the city Tarsus found b. Cappadocia		d. Cilicia	
18. Which of the f a. Macedonia	ollowing provinces does N b. Thracia	OT border Moesia? c. Dacia	d. Pontus	
19. The southern a. Lugdunensis	most part of Gallia was rei b. Belgica	ferred to as c. Narbonensis	d. Aquitania	
20. In which prov a. Judaea	ince was the city of Palmy b. Arabia Petraea		d. Syria	
N.B. Questions 21-30 refer to Map 1: Ancient Rome21. Which of the following would be located in Number 15?a. Servian Wallb. Aurelian Wallc. Velabrumd. Subura				
22. Which of the following would be located in Number 5?a. Baths of Caracallab. Aventine Hillc. Mons Testaceusd. Porticus Aemilia				
	ollowing would be located s b. Praetorian Camp		d. Pomerium	
24. Which of the following would be located in Number 12?a. Palace of Augustusb. Temple of Apollo Sosianusd. Stadium of Domitian				
25. Which of the f a. Quirinal Hill	ollowing would be located b. Collis Hortorum	in Number 3? c. Viminal Hill	d. Ara Pacis	
26. Domus Aurea a. Number15	(Nero's) would be found in b. Number 13	ר c. Number 8	d. Number 6	
27. Via Aurelia wo a. Number 10	ould best be located in b. Number 11	c. Number 12	d. Number 2	

28. Palace of Augu a. Number 7	ustus would be found in b. Number 14	c. Number 6	d. Number 9	
29. Subura would a. Number 1	be found in b. Number 13	c. Number 15	d. Number 6	
30. Which of the f a. Baths of Agripp b. Theatre of Pom		r Number 9? c. Bath of Nero d. Bath of Titus		
	31-40 refer to Map 2: Ar	ncient Middle East	:	
31. Number 13 a. Crete	b. Rhodes	c. Cyprus	d. Lycia	
32. Number 6 a. Macedonia	b. Achaea	c. Thracia	d. Epirus	
33. Number 5 a. Moesia	b. Taurica	c. Pontus	d. Dacia	
34. Number 2 a. Cyrene	b. Alexandria	c. Memphis	d. Gaza	
35. Number 11 a. Arabia	b. Syria	c. Cilicia	d. Judaea	
36. Moesia Inferio a. Number 9	r b. Number 16	c. Number 5	d. Number 1	
37. Parthia a. Number 14	b. Number 10	c. Number 4	d. Number 7	
38. Cappadocia a. Number 17	b. Number 15	c. Number 14	d. Number 3	
39. Which number does NOT touch the Aegean Sea?a. Number 12b. Number 13c. Number 9d. Number 1				
40. Which city is N a. Halicarnassus	NOT found in Number 15? b. Smynra	c. Pergamum	d. Thapsus	
N.B. Questions 41-50 refer to Map 3: The Roman Empire				
41. Number 11 a. Caledonia	b. Hibernia	c. Lugdunensis	d. Raetia	
42. Number 19 a. Lusitania	b. Mauretania	c. Tarraconensis	d. Baetica	

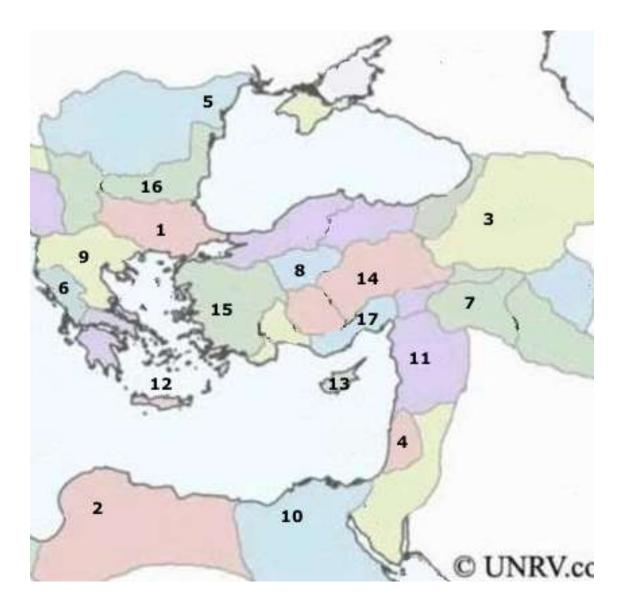
43. Number 21 a. Tyrrhenian Sea	b. Adriatic Sea	c. Aegean Sea	d. Ionian Sea
44. Number 7 a. Dacia	b. Noricum	c. Moesia	d. Bithynia
45. Number 3 a. Narbonensis	b. Lugdunensis	c. Aquitania	d. Belgica
46. Dalmatia a. Number 17	b. Number 9	c. Number 15	d. Number 5
47. Mauretania Tir a. Number 19	ngitana b. Number 10	c. Number 6	d. Number 4
48. Caledonia a. Number 11	b. Number 18	c. Number 2	d. Number 20
49. Which of the fo a. Massilia	d. Avaricum		
50. Which of the fo a. Burdigala	d. Lutetia		

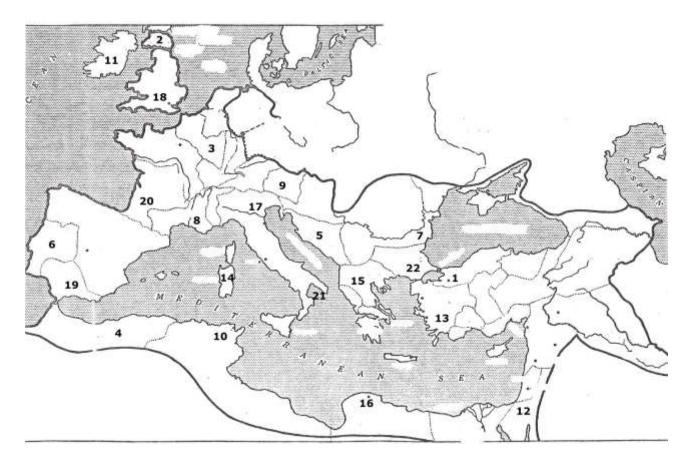
2017 FJCL State Latin Forum Geography Maps

Map #1:Ancient Rome - City









Map #3: Ancient Rome – Empire